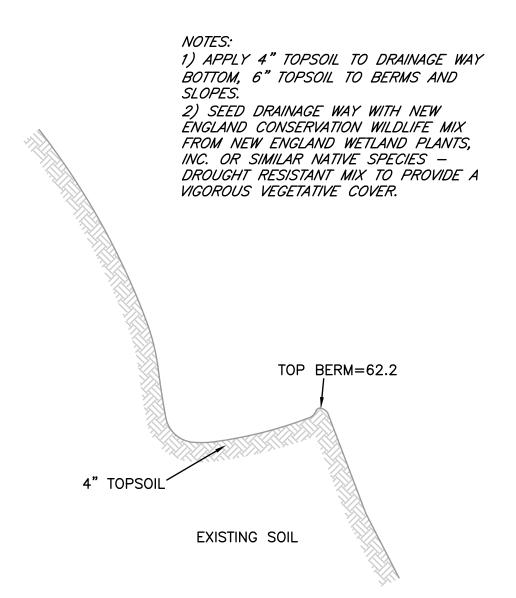
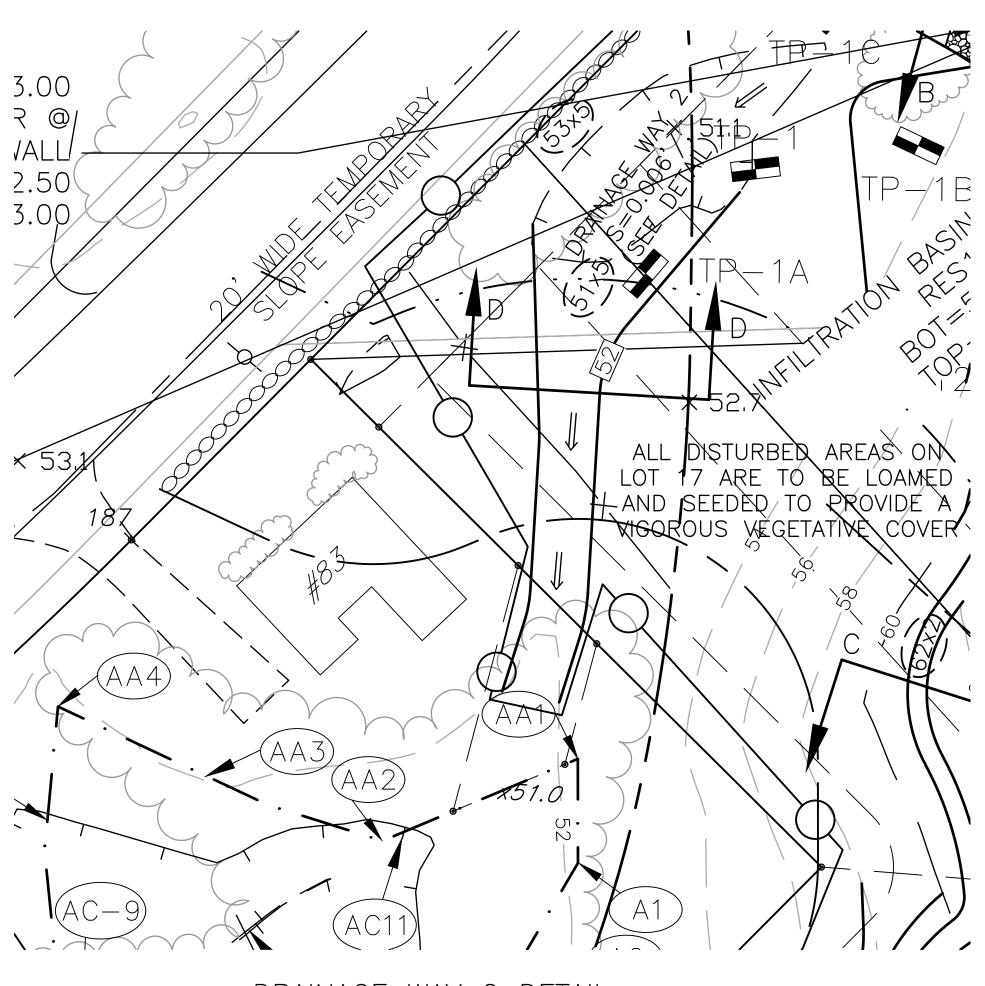


DRAINAGE WAY 1 DETAIL SCALE: 1"=20'



BASE ELEVATION = 55.00

DRAINAGE WAY SECTION C-C SCALE: 1"=20' HOR. 1"=2' VERT.



DRAINAGE WAY 2 DETAIL SCALE: 1"=20'


1) APPLY 4" TOPSOIL TO DRAINAGE WAY BOTTOM, 6" TOPSOIL TO BERMS AND SLOPES. 2) SEED DRAINAGE WAY WITH NEW ENGLAND CONSERVATION WILDLIFE MIX FROM NEW ENGLAND WETLAND PLANTS, INC. OR SIMILAR NATIVE SPECIES — DROUGHT RESISTANT MIX TO PROVIDE A

EXISTING SOIL

BASE ELEVATION = 50.00

VIGOROUS VEGETATIVE COVER.

DRAINAGE WAY SECTION D-D SCALE: 1"=20' HOR. 1"=2' VERT.



DRAINAGE WAY DETAILS SPRING HILL FARMS WENHAM, MASS.

Applicant Spring Hill Ventures 54 Dodge Street Beverly, MA 01915

Hayes Engineering, Inc. 603 Salem Street Wakefield, Mass. 01880 www.hayeseng.com

Engineer

March 7, 2107

			Scale: 1"=AS NOTED	March 7, 2107
0 9 8 7 6 5			WENHAM PLANNING BOARD	Application Filed: Final Plan Filed: Hearing Date: Plan Approved: Plan Signed:
3 2				SHEET 4 OF 4
1	Povision	Data		SHEET 17 OF 17